

MINUTES ATTACHMENTS

PLANNING COMMITTEE MEETING OPEN PORTION OF THE MEETING

WEDNESDAY, 17 JANUARY 2024 AT 5.00 PM VENUE: COUNCIL CHAMBER, TOWN HALL

TABLE OF CONTENTS

6.2.1	Roa Par	Nelson Road, 514 Nelson Road, 12 Ribbon Gum Court and Adjacent and Reserve, 22 Lalwinya Road and 512A Nelson Road Mount Nelson - tial Demolition, Subdivision (17 New Lots), and Associated Works and Iraulic Infrastructure	
	A.	Lynette Taylor - Deputation - Supporting Information	2

Agenda (Open Portion) Planning Committee Meeting - 17/1/2024

Google Maps

PLN-22-848 https://www.google.com/maps/@-42.9249555,147.3234922,393m/...

OVERVIEW OF DEVELOPMENT SITE 512+514 NELSON RD MT NELSON 2024






Imagery ©2023 Airbus, CNES / Airbus, Maxer Technologies, Map data ©2023 50 m





JUNCTION OF E/W SWALE AND N/S SWALE 12 RIBBON GUM CRT








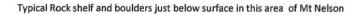
JUNCTION OF E/W SWALE AND N/S SWALE 12 RIBBON GUM CRT




Typical Rock shelf and boulders just below surface in this area of Mt Nelson









Over flow of East/West swale 2017

